

Levasseur and Carmel Families Web and social media capsule



A magnificent monument in memory of Laurent Levasseur and his wife Marie Marchand

After 2 years' work, Laurent Levasseur, his family and all of his descendants now have a monument commemorating this pioneer, founder of a long Levasseur lineage. This stela was installed at the end of October 2023, where he lived most of his life: in front of the majestic St. Lawrence River, a stone's throw from the beautiful « Narrow Roads River » now the Etchemin River. It was in the midst of the Covid-19 pandemic that the idea was born to pay tribute to this man and his wife, the procreators of the largest number of Levasseurs in America. This project took a great deal of research, consulting with many people and documents. And it is with great enthusiasm that the city of Lévis allowed its Etchemin DomainPark to serve as a permanent host to the memorial of one of its earliest settlers on the Lauzon coast around 1669.



We invite you to become a member of our association and contribute through articles, to enrich our archive center on the Levasseur and Carmel families.

The plaque that adorns it and commemorates Laurent Levasseur, his wife and says:

Very close to here lived Laurent Levasseur (around 1648 - 1726), his wife Marie Marchand (around 1651 - 1716) and their 14 children.

Around 1663, a young man who was barely 15 years old, originally from Bois-Guillaume (Rouen) in France, arrived in New France. By the year 1669 he had settled on the coast of Lauzon. He would figure among the first settlers of the new seigneury of Lauzon, along with Louis Marchand, whose daughter Marie he would marry the following year.

The land where they would settle sits only a few hundred yards from here, in the Etchemin Domain Park. It was a nice pièce of land, 40 arpents (about 7600 feet) long towards the south east, by 3 arpents (570 feet) wide on the St Lawrence River.

Laurent and Marie are the ancestors of a very long lineage of Levasseurs that we find all over Canada and the United States, and in particular from Lévis to Gaspésie and throughout New Brunswick.

It is with gratitude and honor that the Levasseur Association of America wishes to highlight the commitment of Laurent, Marie and their descendants to this part of the world that became their native land and ours.

August 2023

This project was financed entirely by contributions from the members of our association. A total of 32 donors gave over \$7,600. Four of them contributed more than \$1,000 each, and for this reason we have engraved their names on the monument. We acknowledge and give sincere thanks to all our generous sponsors in the following table:

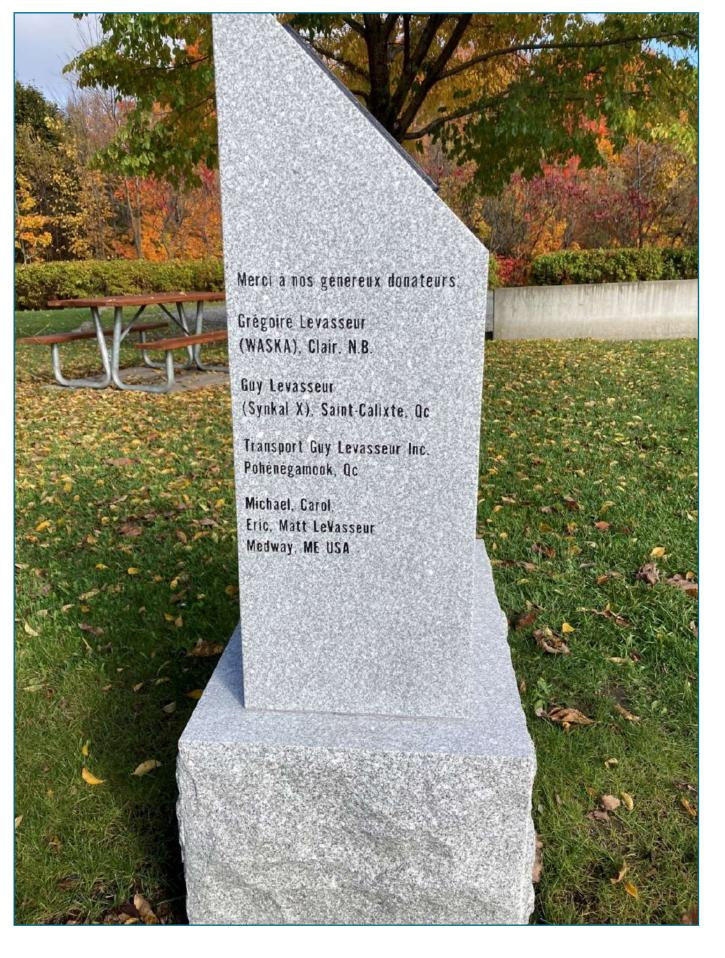
Gold, Silver and Bronze Donors	
Sinkal X (Guy Levasseur) St-Calixte. Qc (GOLD)	Transport Guy Levasseur (Véronique Levasseur), Pohénégamook, Qc (GOLD)
Waska (Grégoire Levasseur), Clair, NB (GOLD)	Michael, Carol, Eric and Matt LeVasseur, Medway, ME, USA (GOLD)
François Levasseur, Québec, Qc (SILVER)	Richard Levasseur (BRONZE)
Other donors in alphabetical order	
Adrien Levasseur	Alexandre Levasseur
Gerard Carleton	Francis Lefèbvre
Ginette Levasseur	Gilles Levasseur
Henri Levasseur	Heidi Levasseur
Jean-Pierre Levasseur	Huguette Richard Levasseur
Josée Levasseur	Joceline Levasseur
Nathan Levasseur	Juliet & Wilder Goodman
Paul Levasseur	Paul Levasseur
Pierre LeVasseur	Paule Truchon
Robert Coulombe	Raymond Levasseur
Ronald Carleton	Robert Levasseur
Anonymous donations (3)	Roxane Levasseur
"GOLD" donors \$1,000 and over - "SILVER" donor \$500 - « BRONZE" donor \$250	

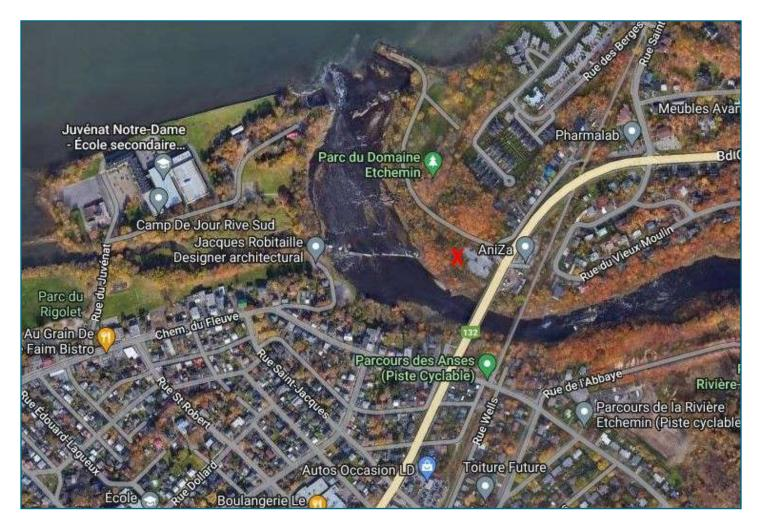
hank

This project was made possible thanks to the initiative of one of our members and former director, Alex Levasseur. The Association is deeply grateful to him. Some photos of the site and the monument:

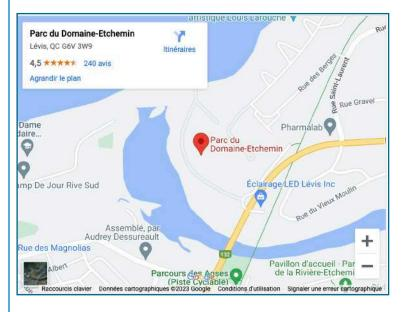








Etchemin Domain Park (Parc du Domaine-Etchemin)



Parc du Domaine-Etchemin (Lévis, Chaudière-Appalaches, Quebec) is a park located near « Cimetière des Frères-de-l'Institution-Chrétienne" and « Parc Aline-Welsh-Murphy ».

For more information on the route to this place, you can easily find the route with the Google Maps application or similar.

https://maps.app.goo.gl/iSr8KgHovkqUMAb69

Participated in this article: Alex Levasseur (research, texts), Jean-Pierre Levasseur (editing and distribution) and Pierre LeVasseur (translation into English). Tip: Clicking on some illustrations and highlighted sentences lead to additional external links.